

இந்திய அரசு

இந்திய வானிலை ஆய்வு துறை மண்டல வானிலை ஆய்வு மையம் 6, கல்லூரி சாலை, சென்னை–600006

தொலைபேசி : 044- 2827195**1**



GOVERNMENT OF INDIA

INDIA METEOROLOGICAL DEPARTMENT Regional Meteorological Centre No. 6, College Road, Chennai-600006 Phone: 044-28271951

DATE: Wednesday, April 17, 2024 (28 Chaitra 1946)

Time of issue: 1300 Hrs IST

DAILY WEATHER REPORT FOR TAMILNADU, PUDUCHERRY & KARAIKAL AREA

Summary of observations over Tamil Nadu and Puducherry recorded at 0830 hrs IST:

Rainfall occurred at one or two places over South Tamilnadu. Dry weather prevailed over North Tamilnadu, Puducherry and Karaikal area.

CHIEF AMOUNT OF RAINFALL IN CENTIMETERS:

Servalar Dam (dist Tirunelveli), Tenkasi AWS (dist Tenkasi) 1 each.

DESCRIPTION OF TEMPERATURE:

During the 24-hr ending 08:30 IST of today (17.04.2024), the maximum temperatures over Tamilnadu were above normal at a few pockets over Tamilnadu, Puducherry & Karaikal area.

They were 37°C to 40°C over the plains of north interior Tamilnadu, 33°C to 37°C over the north coastal areas and plains of south Tamilnadu, Puducherry & Karaikal and 20°C to 30°C over the hilly areas.

Highest maximum temperature was recorded over **Erode: 40.4**°C **(+2.6**°C) followed by **Salem: 39.5**°C **(+1.7**°C).

Chennai recorded normal- above normal maximum temperatures (MBK: 37.6°C and NBK: 35.7°C).

MAXIMUM TEMPERATURE (24 HOURS CHANGE):

Markedly rise (4.1° C or more)	
Appreciably rise (2.1° C to 4.0° C)	
Appreciable fall (-2.1 ° C to -4.0° C)	
Markedly fall (-4.1° C or less)	
No large change (-2.1° C to 2.0° C)	Over the entire subdivision.

MAXIMUM TEMPERATURE (DEPARTURE):

Markedly above normal	
(5.1 °C or more)	
Appreciably above Normal	Over Nilgiris district.
(3.1-5.0 °C)	, and the second
Above normal (1.6° C to 3.0° C)	Over Chennai, Dharmapuri, Erode, Karur, Salem,
, ,	Thirupattur, Ramanathapuram and Coimbatore
	districts.
Below normal (-1.6 ° to -3.0 ° C)	
Appreciably below normal	

(-3.1 to -5.0°C)	
Markedly below normal (-5.1 or less)	
Normal (-1.5° C to 1.5° C)	Over the rest of the subdivision.

Namakkal recorded the lowest minimum temperature of 21.0°C in the plains of the region.

MINIMUM TEMPERATURE (24 HOURS CHANGE):

Markedly rise (4.1° c or more)	
Appreciable rise (2.1 ° C to 4.0°)	Over Nilgiris district.
Appreciable fall (-2.1° C to -4.0°)	
Markedly fall (-4.1° C or less)	
No large change (-2.0° C to 2.0° C)	Over the rest of the subdivision.

MINIMUM TEMPERATURE (DEPARTURE):

Markedly above normal	
(5.0 ° C or more)	
Appreciably above Normal (3.1° C to 5.0 ° C)	Over Nilgiris district.
Above Normal (1.6 °C to 3.0 °C)	Over Coimbatore and Thirupattur districts.
Below normal (-1.6 ° to -3.0 ° C)	Over Erode district.
Appreciably below normal (- 3.1° C to -5.0°C)	
Markedly below normal (- 5.0° C or less)	
Normal (-1.5° C to 1.5° C)	Over the rest of the subdivision.

Synoptic Meteorological feature:

A trough runs from Gulf of Mannar to south Telangana across Interior Tamil Nadu & Rayalaseema at 1.5 km above mean sea level.

Yesterday's trough from Marathwada to South Interior Karnataka now runs from south Vidarbha to South Interior Karnataka across Marathwada & North Interior Karnataka at 0.9 km above mean sea level.

Yesterday's cyclonic circulation over south Tamil Nadu & neighbourhood extending upto 1.5 km above mean sea level has also become less marked.

FORECAST & WARNINGS FOR TAMILNADU AND PUDUCHERRY FOR NEXT SEVEN DAYS

	Light to Moderate rain is likely to occur at one or two places over South
De 1 (17 04 2024)	Tamilnadu, Western Ghats districts of North Tamilnadu.
Day 1 (17.04.2024)	Dry weather is very likely to prevail over rest Tamilnadu, Puducherry and
	Karaikal area.
	Light to Moderate rain with thunderstorm and lighting is likely to occur at
	one or two places over South Tamilnadu, Western Ghats districts of North
Day 2 (18.04.2024)	Tamilnadu.
	Dry weather is very likely to prevail over rest Tamilnadu, Puducherry and
	Karaikal area.
Day 2 (10 04 2024)	Light to Moderate rain with thunderstorm and lighting is likely to occur at
Day 3 (19.04.2024)	one or two places over Interior Tamilnadu.

	Dry weather is very likely to prevail over Coastal Tamilnadu, Puducherry
	and Karaikal area.
Dev. 4 (20.04.2024)	Light to Moderate rain is likely to occur at one or two places over Tamilnadu,
Day 4 (20.04.2024)	Puducherry and Karaikal area.
Dev. 5 (21 04 2024)	Light to Moderate rain is likely to occur at one or two places over Tamilnadu,
Day 5 (21.04.2024)	Puducherry and Karaikal area.
Dev. 6 (22.04.2024)	Light to Moderate rain is likely to occur at one or two places over Tamilnadu,
Day 6 (22.04.2024)	Puducherry and Karaikal area.
Dev. 7 (22 04 2024)	Light to Moderate rain is likely to occur at one or two places over Tamilnadu,
Day 7 (23.04.2024)	Puducherry and Karaikal area.

Day 2 (18.04.2024) & Day 3 (19.04.2024) Thunderstorm & lightning is likely to occur at one or two places over Tamilnadu.	THUNDERSTORM WARNING	
	&	Thunderstorm & lightning is likely to occur at one or two places over Tamilnadu .

HEAT WAVE WARNING	
Day 2 (18.04.2024)	
&	Heat wave conditions are very likely to prevail at isolated pockets over North
Day 3 (19.04.2024)	Interior Tamilnadu.

	TEMPERATURE FORECAST
Day 1 (17.04.2024) to Day 5 (21.04.2024)	Maximum Temperature: Gradual rise in maximum temperatures up to 2°C during the next three days and slight fall during the subsequent two days. Relative Humidity (17.04.2024 to 19.04.2024): Humidity is likely to be about 30-50% in the afternoon hours and 40-70% during the rest of the day over the plains of interior districts; and 50-80% over the coastal areas during the next five days.
Day 1 (17.04.2024)	Maximum temperature is likely to be 2-3°C above normal at a few pockets over north Tamilnadu during the next two days. It is likely to be 37°C to 40°C at many pockets over the plains of the north interior districts; and 34°C to 38°C in most pockets over north coastal & south Tamilnadu, Puducherry & Karaikal during the next 2 days.
Day 2 (18.04.2024) & Day 3 (19.04.2024)	Maximum temperature is likely to be 3-5°C above normal at a few pockets over north interior Tamilnadu during 18.04.2024 & 19.04.2024. It is likely to be 38-41°C at many pockets over the plains of the interior districts during 18.04.2024 & 19.04.2024.
Day 4 (20.04.2024) & & Day 5 (21.04.2024)	Gradual fall in maximum temperatures upto 2°C is likely over interior Tamilnadu during 20.04.2024 & 21.04.2024.

TEMPERATURE WARNING	
Day 1 (17.04.2024) to Day 3 (19.04.2024)	Due to high temperatures and humid conditions, hot and discomfort weather is likely at isolated pockets over Tamilnadu during the next three days.

LOCAL FORECAST FOR CHENNAI CITY AND NEIGHBOURHOOD	
For next 24 hours	Sky condition is likely to be partly cloudy. Maximum temperature is likely to be 36-37 °C and Minimum temperature is likely to be 26-27 °C.
For next 48 hours	Sky condition is likely to be partly cloudy. Maximum temperature is likely to be 37-38 °C and Minimum temperature is likely to be 26-27 °C.

P. SENTHAMARAI KANNAN, SCIENTIST 'F' For Deputy Director General of Meteorology, Regional Meteorological Centre, Chennai

OBSERVATIONS RECORDED AT 0830 HRS IST OF DATE:17-04-2024 (28 Chaitra 1946 SAKA)												
	Temperature Degrees celsius				Humidity percentage		Rainfall					
	Maximum		Minimum		At	D	Millimeters			Centimeters		
Stations	Past	Dep.	Past Dep.		0830	Dep. from	Past	Seasons	Departure	Year's	A	Weather remarks
	24			Hrs	normal	24	total	from	total	Annual normal		
	Hrs	normal	Hrs	normal	IST	lioi iliai	Hrs	from	normal	from 110	noi mai	
	°C	°C	°C	°C	%	%	mm	1-3- 2024	mm	1-1- 2024	cm	
Adiramapattinam	35.7	1.3	26.5	-0.2	76	0	0.0	17.7	-35.9	5	124	
Chennai	35.7	0.9	27.5	0.3	77	2	0.0	0.0	-12.6	7	140	
Chennai_AP	37.6	1.6	26.0	-0.5	76	4	0.0	0.0	-18.8	8	138	z*
Coimbatore_AP	37.4	1.1	25.8	1.7	53	-22	0.0	0.0	-25.9	2	59	z*
Coonoor	24.0	-0.6	15.2	-0.2	85	10	0.0	184.6	36.3	33	159	
Cuddalore	35.4	0.9	26.6	0.5	84	9	0.0	0.0	-25.4	15	134	
Dharmapuri	39.3	2.4	24.0	-0.1	64	-4	0.0	0.0	-41.9	1	91	
Erode	40.4	2.6	21.5	-1.6	72	8	0.0	0.0		1		
Kanyakumari	34.0	0.8	27.2	0.9	66	-7	0.0	82.1	21.9	9	75	
KarurParamathi	39.0	1.7	24.5	-0.8	72	-1	0.0	0.0	-28.5	2	59	
Karaikal	33.6	-0.6	27.2	0.7	75	-2	0.0	2.0	-36.7	24	150	
Kodaikanal	20.4	-0.6	11.4	-0.8	37	-33	0.0	34.3	-92.6	12	158	
Madurai_City	37.4	0.9	25.0	0.3	74	1	0.0	12.9		2		
Madurai_AP	36.6	-1.1	26.5	0.7	70	3	tr	16.2	-28.9	3	85	d*
Nagapattinam	34.6	0.5	26.2	-0.3	80	2	0.0	0.5	-39.4	29	143	
Namakkal	38.0		21.0		NA		0.0	0.0		1		
Palayamkottai	35.1	-1.5	26.2	0.6	71	-7	0.0	2.0	-76.6	5	73	
Pamban	35.2	0.7	27.0	-0.5	84	9	0.0	51.7	5.2	12	91	
Parangipettai	34.9		25.6		74		0.0	0.0	-36.0	14	139	
Puducherry	35.4	0.8	26.9	0.4	83	6	0.0	0.0	-29.5	18	134	
Salem	39.5	1.7	26.0	0.6	68	-2	0.0	2.2	-33.1	Tr	102	Z*
Thanjavur	37.5		27.4		74		0.0	1.0	-18.5	6	95	
Thirupattur	38.8	1.6	26.2	1.7	55	-16	0.0	0.0	-23.5	Tr	95	
Tiruchirappalli_AP	38.7	0.7	27.0	0.6	70	0	0.0	0.0	-27.2	1	87	Z*
Tiruthani	38.4	1.1	24.8	-0.2	59	-10	0.0	0.0	-21.2	3	101	
Tondi	36.0	2.1	26.6	-0.3	81	5	0.0	17.8	-41.5	4	88	
Thoothukudi	33.3	-0.2	26.9	1.1	78	-1	0.0				63	
Udagamandalam	27.4	4.8	14.9	3.9	69	0	0.0	0.0	-62.5	5	116	
Valparai	30.0	1.7	16.0	-0.8	91	4	0.0	35.2	-62.1	13	290	
Vellore	38.6	0.1	25.1	0.1	59	-15	0.0	0.0	-27.7	2	103	

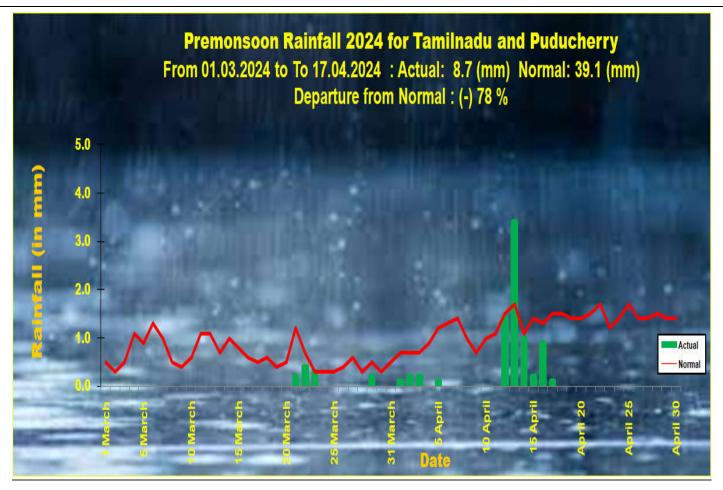
^{*}Weather at 0830 hours IST. Other remarks refer to preceding 24 hours. NA-Not avble D-Duststorm l-Lightning d-drizzle m-mist s-snow r-rain h-hail f-fog p-shower z-haze t-thunderstorm tr-rainfall not measurable. Tr-rainfall 0.01 to 0.49 cm AP-Airport plus sign omitted when departures above normal.

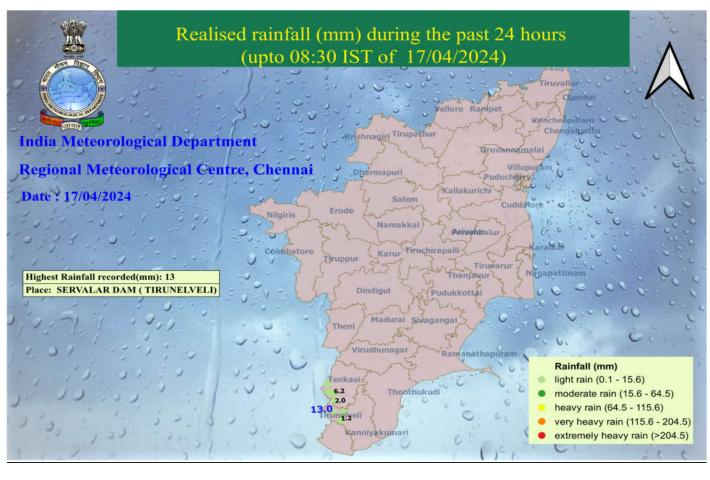
GOVERNMENT OF INDIA, MINISTRY OF EARTH SCIENCES INDIA METEOROLOGICAL DEPARTMENT

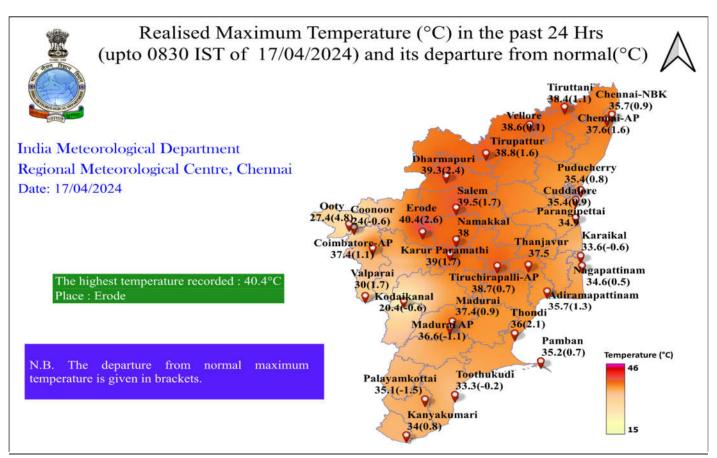
REGIONAL METEOROLOGICAL CENTRE, CHENNAI

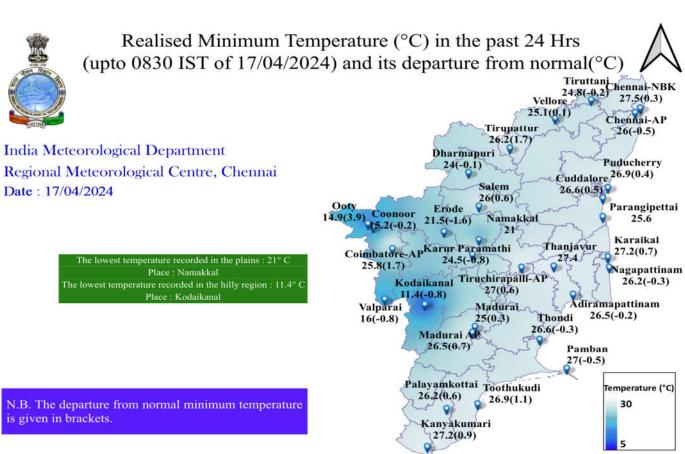
	47 64 6664	E 04 00 000
Districtwise daily /	essonal rainfall distribution for Tamil N	adu & Puducherry

PRI	E-MONSOON RAINFALL 2024		17.04.2024	,	From 01.03.2024 to 17.04.2024			
CODE	NAME	ACTUAL in mm	NORMAL in mm	PDN*	ACTUAL in mm	NORMAL in mm	PDN*	
	STATES							
31	TAMIL NADU	0.1	1.5	-96	8.8	39.1	-78	
	MET. SUBDIVISIONS							
31	TAMIL NADU & PUDUCHERRY	1			 			
534	ARIYALUR	0.0	0.6	-100	1.9	19.2	-90	
687	CHENGALPATTU	0.0	0.1	-100	0.0	14.2	-100	
461	CHENNAI	0.0	0.1	-100	0.0	11.8	-100	
462	COMBATORE	0.0	2.7	-100	4.6	49.4	-91	
463	CUDDALORE	0.0	0.5	-100	0.0	27.1	-100	
464	DHARMAPURI	0.0	2.3	-100	0.0	36.2	-100	
465	DINDIGUL	0.0	2.7	-100	12.7	55.1	•77	
466	ERODE	0.0	2.6	-100	0.9	40.7	-98	
688	KALLAKURICHI	0.0	0.6	-100	0.0	18.4	-100	
467	KANCHEEPURAM	0.0	0.1	-100	0.0	13.6	-100	
468	KANYAKUMARI	0.0	3.5	-100	36.7	98.9	-63	
636	KARAIKAL	0.0	0.1	-100	2.0	38.7	-95	
469	KARUR	0.0	1.3	-100	0.0	28.2	-100	
470	KRISHNAGIRI	0.0	1.7	-100	0.0	31.4	-100	
471	MADURAI	0.0	1.5	-100	16.8	47.2	-64	
695	MAYILADUTHURAI	0.0	0.6	-100	0.0	32.1	-100	
472	NAGAPATTINAM	0.0	0.5	-100	17.0	39.5	-57	
473	NAMAKKAL	0.0	1.3	-100	0.0	30.7	-100	
474	NLGRIS	0.0	2.4	-100	30.6	72.1	-58	
475	PERAMBALUR	0.0	1.7	-100	0.0	19.2	-100	
476	PUDUCHERRY	0.0	0.0	-100	0.0	29.5	-100	
477	PUDUKKOTTAI	0.0	0.5	-100	8.3	26.9	-69	
478	RAMANATHAPURAM	0.0	1.0	-100	14.5	51.3	•72	
689	RANIPET	0.0	0.8	-100	0.0	16.8	-100	
479	SALEM	0.0	2.2	-100	0.1	38.1	-99	
480	SIVAGANGA	0.0	1.1	-100	6.4	44.9	-86	
690	TENKASI	1.3	3.2	-59	30.0	96.1	-69	
481	THANJAVUR	0.0	0.7	-100	10.1	30.5	-67	
482	THENI	0.0	3.8	-100	17.6	66.6	-74	
483	TIRUNELVELI	0.9	0.7	27	69.3	75.9	-9	
691	TIRUPATTUR	0.0	0.8	-100	0.0	21.6	-100	
535	TIRUPPUR	0.0	1.0	-100	0.0	30.6	-100	
484	TIRUVALLUR	0.0	0.4	-100	0.3	16.2	-98	
485	TIRUVANNAMALAI	0.0	1.4	-100	0.0	21.3	-100	
486	TIRUVARUR	0.0	0.8	-100	6.5	33.4	-81	
488	ТООТНИКИВІ	0.0	0.8	-100	14.9	60.9	-76	
487	TRICHY	0.0	1.4	-100	3.0	25.4	-88	
489	VELLORE	0.0	2.0	-100	0.0	23.4	-100	
490	VILLUPURAM	0.0	0.3	-100	0.0	13.6	-100	
491	VIRUDHUNAGAR	0.0	2.0	-100	31.7	58.7	-100	
701	SUBDIVISION RAINFALL	0.1	1.5	-96	8.7	39.1	-78	
MEND		0.1			arture from Norm		*10	
- Carrier	PDN*	1			arture from Norm anding at 0830 h			









<u>Legends:</u>						
North Tamil Nadu	Chennai, Kancheepuram, Chengalpattu, Tiruvallur, Cuddalore, Villupuram,					
(NTN) districts	Tirupattur, Vellore, Ranipet, Kallakurichi, Tiruvannamalai, Krishnagiri,					
	Dharmapuri, Salem, Namakkal, Karur, Erode, Thanjavur, Tiruvarur,					
	Mayiladuthurai, Nagapattinam, Pudukottai, Nilgiris, Coimbatore, Tiruppur,					
	Tiruchirapalli, Ariyalur, Perambalur.					
South Tamil Nadu	Dindigul, Theni, Virudhunagar, Madurai, Sivagangai, Ramanathapuram,					
(STN) districts	Thoothukudi, Thenkasi, Tirunelveli, Kanyakumari.					
Interior Tamil Nadu	Tirupattur, Vellore, Ranipet, Kallakurichi, Tiruvannamalai, Kancheepuram,					
(ITN) districts	Krishnagiri, Dharmapuri, Salem, Namakkal, Karur, Erode, Nilgiris,					
	Coimbatore, Tiruppur, Tiruchirapalli, Ariyalur, Perambalur, Sivagangai,					
	Virudhunagar, Theni, Dindigul, Madurai, Thenkasi.					
North interior Tamil	Tirupattur, Vellore, Ranipet, Kallakurichi, Tiruvannamalai, Kancheepuram,					
Nadu (NITN) districts	Krishnagiri, Dharmapuri, Salem, Namakkal, Karur, Erode, Nilgiris,					
	Coimbatore, Tiruppur, Tiruchirapalli, Ariyalur and Perambalur.					
South interior Tamil	Sivagangai, Virudhunagar, Theni, Dindigul, Madurai, Thenkasi.					
Nadu (SITN) districts						
Coastal Tamil Nadu	Tiruvallur, Chennai, Chengalpattu, Villupuram, Cuddalore, Thanjavur,					
(CTN) districts	Tiruvarur, Mayiladuthurai, Nagapattinam, Pudukottai, Ramanathapuram,					
	Thoothukudi, Tirunelveli, Kanyakumari.					
North Coastal Tamil	Tiruvallur, Chennai, Chengalpattu, Villupuram, Cuddalore, Thanjavur,					
Nadu (NCTN)	Tiruvarur, Mayiladuthurai, Nagapattinam, Pudukottai.					
districts						
South Coastal Tamil	Ramanathapuram, Thoothukudi, Tirunelveli, Kanyakumari.					
Nadu (SCTN) districts						
Delta Districts	Thanjavur, Tiruvarur, Nagapattinam, Mayiladuthurai, Pudukottai and Karaikal area.					
Delta and Adjoining districts	Thanjavur, Tiruvarur, Nagapattinam, Mayiladuthurai, Pudukottai, Karaikal and Tiruchirapalli, Perambalur, Ariyalur, Cuddalore.					
WISHINGS	and Thuchhapani, Teranibatur, Arryaiur, Cuddaiore.					
Western Ghat districts	Nilgiris, Coimbatore, Tiruppur, Theni, Dindigul, Thenkasi, Virudhunagar					
PDC	Puducherry and Karaikal					

For more details visit www.mausam.imd.gov.in/chennai