

# இந்திய அரசு

இந்திய வானிலை ஆய்வு துறை மண்டல வானிலை ஆய்வு மையம் 6, கல்லூரி சாலை, சென்னை–600006 தொலைபேசி: 044- 28271951

150

#### **GOVERNMENT OF INDIA**

INDIA METEOROLOGICAL DEPARTMENT Regional Meteorological Centre No. 6, College Road, Chennai-600006 Phone: 044-28271951

DATE: Friday, June 14, 2024 (24 Jyaistha 1946)

Time of issue: 1310 Hrs IST

#### DAILY WEATHER REPORT FOR TAMILNADU, PUDUCHERRY & KARAIKAL AREA

### Summary of observations over Tamil Nadu and Puducherry recorded at 0830 hrs IST:

Rainfall occurred at one or two places over Tamilnadu. Dry weather prevailed over Puducherry and Karaikal area.

CHIEF AMOUNT OF RAINFALL IN CENTIMETERS: Cheyyar (dist Tiruvannamalai), Thirukalukundram (dist Chengalpattu), Mahabalipuram (dist Chengalpattu), Arani (dist Tiruvannamalai) 2, Hosur AWS(dist Krishnagiri) 2 each, Puduchatram (dist Namakkal), Edapadi (dist Salem), Cheyyur (distChengalpattu), Kalavai PWD (dist Ranipet), Kariyakovil Dam (dist Salem), Hogenekal (dist Dharmapuri), Hosur (dist Krishnagiri), Rasipuram (distNamakkal), Maduranthagam (dist Chengalpattu), Walajabad (distKancheepuram), Vembakkam (dist Tiruvannamalai), Mangalapuram (distNamakkal), Barwood (dist The Nilgiris), Virinjipuram AWS (dist Vellore), Omalur (dist Salem) 1 each.

#### **DESCRIPTION OF TEMPERATURE:**

During the 24-hr ending 08:30 IST of today **(14.06.2024)**, the maximum temperatures were **generally near normal to above normal / below normal at isolated places** over Tamilnadu, Puducherry and Karaikal area.

Highest maximum temperature was recorded at Madurai (Airport): 38.2°C.

Maximum temperature was 33-37°C over the plains of North Interior Tamilnadu; 37-38°C over the plains of South Interior Tamilnadu; 34-36°C over North Coastal Tamilnadu, Puducherry & Karaikal area; 31-36°C over South Coastal Tamilnadu and 21°C-26°C over the hilly areas.

Chennai recorded below normal maximum temperature (MBK: 35.6°C, -1.7°C and NBK: 35.0°C, -2.0°C)

### **MAXIMUM TEMPERATURE (24 HOURS CHANGE):**

Markedly rise (4.1° C or more)	Over Coimbatore (Airport) district.
	Over Dharmapuri, Erode, Dindigul, Tirunelveli, Nilgiris,
	Coimbatore (Valparai) and Vellore districts.
<b>Appreciable fall</b> (-2.1 ° C to -4.0° C)	Over Ramanathapuram district.
Markedly fall (-4.1° C or less)	
<b>No large change</b> (-2.1° C to 2.0° C)	Over the rest of the subdivision.

#### MAXIMUM TEMPERATURE (DEPARTURE):

Markedly above normal	
(5.1 °C or more)	
Appreciably above Normal (3.1-5.0 °C)	Over Madurai district.
<b>Above normal (</b> 1.6° C to 3.0° C)	Over Karur, Dindigul, Nilgiris and Coimbatore districts.
<b>Below normal</b> (-1.6 ° to -3.0 ° C)	Over Chennai and Trichy districts & Karaikal area.
Appreciably below normal	
(-3.1 to -5.0°C)	
Markedly below normal (-5.1 or less)	
<b>Normal</b> (-1.5° C to 1.5° C)	Over the rest of the subdivision.

Namakkal recorded the lowest minimum temperature of 19.0°C in the plains of the region.

#### MINIMUM TEMPERATURE (24 HOURS CHANGE):

Markedly rise (4.1° c or more)	
Appreciable rise (2.1 ° C to 4.0°)	Over Chennai and Tiruvallur districts.
Appreciable fall (-2.1° C to -4.0°)	
Markedly fall (-4.1° C or less)	
No large change (-2.0° C to 2.0° C)	Over the rest of the subdivision.

#### MINIMUM TEMPERATURE (DEPARTURE):

Markedly above normal	
(5.0 ° C or more)	
Appreciably above Normal	
(3.1° C to 5.0 ° C)	
<b>Above Normal (</b> 1.6 °C to 3.0 °C <b>)</b>	Over Kanyakumari and Nilgiris districts.
<b>Below normal (-1.6 ° to -3.0 ° C)</b>	Over Karur and Coimbatore districts.
Appreciably below normal	Over Erode district.
(- 3.1° C to -5.0°C)	
Markedly below normal	
(- 5.0° C or less)	
<b>Normal</b> (-1.5° C to 1.5° C)	Over the rest of the subdivision.

## **Synoptic Meteorological Features:**

Yesterday's trough from Telangana to central parts of Bay of Bengal now runs from Rayalaseema to central Bay of Bengal across Westcentral Bay of Bengal between 3.1 km & 5.8 km above mean sea level.

Conditions are favourable for further advance of Southwest Monsoon into some more parts of Coastal Andhra Pradesh during next 4-5 days.

#### FORECAST & WARNINGS FOR TAMILNADU AND PUDUCHERRY FOR NEXT SEVEN DAYS

Day 1	Light to moderate rain with thunderstorm and lightning is likely to occur at
(14.06.2024)	one or two places over Tamilnadu, Puducherry and Karaikal area.

Day 2	Light to moderate rain with thunderstorm and lightning is likely to occur at
(15.06.2024)	one or two places over Tamilnadu, Puducherry and Karaikal area.
Day 3	Light to moderate rain at a few places with thunderstorm and lightning at one
(16.06.2024)	or two places is likely to occur over Tamilnadu, Puducherry and Karaikal area
Day 4	Light to moderate rain at a few places with thunderstorm and lightning at one
(17.06.2024)	or two places is likely to occur over Tamilnadu, Puducherry and Karaikal area.
Day 5	Light to moderate rain with thunderstorm and lightning is likely to occur at
(18.06.2024)	one or two places over Tamilnadu, Puducherry and Karaikal area.
Day 6	Light to moderate rain is likely to occur at one or two places over Tamilnadu,
(19.06.2024)	Puducherry and Karaikal area.
Day 7	Light to moderate rain is likely to occur at one or two places over Tamilnadu,
(20.06.2024)	Puducherry and Karaikal area.

	TEMPERATURE FORECAST
Day 1 (14.06.2024) to Day 5 (18.06.2024)	Maximum Temperature is likely to be above normal by 2-3°C at isolated pockets over Tamilnadu, Puducherry & Karaikal during 13.06.2024 to 17.06.2024.

	THUNDERSTORM WARNING
Day 1 (14.06.2024) to Day 5 (18.06.2024)	Thunderstorm, lightning is likely to occur at one or two places over <b>Tamilnadu</b> , <b>Puducherry and Karaikal area</b> .

LOCA	LOCAL FORECAST FOR CHENNAI CITY AND NEIGHBOURHOOD						
	Sky condition is likely to be partly cloudy. Light / Moderate rain with thunderstorm						
For next 24 hours	and lightning is likely to occur in some areas during evening/ night. Maximum						
	temperature is likely to be 35-36°C and Minimum temperature is likely to be 27-28°C.						
	Sky condition is likely to be partly cloudy. Light / Moderate rain with thunderstorm						
For next 48 hours	and lightning is likely to occur in some areas during evening/ night. Maximum						
Tol flext 40 flours	temperature is likely to be around 36°C and Minimum temperature is likely to be 27-						
	28°C.						

P. SENTHAMARAI KANNAN, SCIENTIST 'F' For Deputy Director General of Meteorology, Regional Meteorological Centre, Chennai

OBSERVATIONS REC	CORDE	D AT 08	30 HR	S IST OF	DATE:	14-06-202	4 (24	Jyaistha 19	946 SAKA )			
	Тє	mperatu cels	•	grees	1	midity entage			Rainfall			
	Maximum Mi		Mir	nimum At			Millimeters			Centi	Centimeters	
Stations	Past 24	Dep. from	Past 24	Dep. from	0830 Hrs IST	Dep. from normal	Past 24	Seasons total from	Departure from	Year's total	Annual normal	Weather remarks
	Hrs ∘C	oC °C	Hrs ∘C	normal °C	%	%	Hrs	1-6-2024	normal mm	1-1- 2024	cm	
Adiramapattinam	34.2	-0.3	26.8	0.3	73	4	0.0	78.5	59.1	30	124	
Chennai	35.0	-2.0	28.0	0.0	74	10	2.8	119.3	83.1	21	140	r*
Chennai_AP	35.6	-1.7	26.3	-1.2	75	13	tr	137.1	97.1	23	138	d*
Coimbatore_AP	33.4	1.1	24.2	1.2	84	5	0.0	7.1	-3.3	25	59	m*
Coonoor	22.0	-1.2	15.2	-0.3	77	1	tr	45.9	12.1	73	159	d*
Cuddalore	36.2	-0.7	28.1	1.5	77	8	0.0	91.4	67.5	31	134	
Dharmapuri	33.8	0.1	24.0	0.0	72	1	tr	70.0	26.4	26	91	d*
Erode	36.6	-0.7	20.0	-3.1	77	15	0.0	79.8		17		
Kanyakumari	31.3	0.6	26.3	1.8	72	-10	0.0	87.7	41.0	42	75	
KarurParamathi	35.5	2.5	23.0	-1.8	68	-4	0.0	51.2	33.9	23	59	
Karaikal	34.7	-1.7	27.8	0.8	74	6	0.0	41.5	6.6	37	150	
Kodaikanal	22.0	2.8	13.2	0.5	76	-5	0.0	73.8	22.8	43	158	
Madurai_City	37.8	3.4	24.0	-1.0	76	0	0.0	63.4		21		
Madurai_AP	38.2	0.8	26.1	-0.3	65	5	0.0	71.9	50.7	20	85	
Nagapattinam	35.5	-1.0	26.1	-0.8	77	7	0.0	46.5	21.6	43	143	
Namakkal	34.0		19.0		NA		0.0	83.4		27		
Palayamkottai	37.1	1.2	26.7	0.5	75	5	0.0	7.0	0.8	15	73	
Pamban	33.6	-0.1	27.6	-0.1	84	9	0.0	35.3	29.6	34	91	
Parangipettai	34.7		26.5		85		0.0	82.1	58.2	30	139	
Puducherry	36.2	-0.6	28.2	1.4	74	4	0.0	34.1	9.4	27	134	
Salem	33.7	-0.9	24.1	-0.2	80	3	3.5	153.0	105.2	38	102	r*
Thanjavur	34.0		27.0		69		0.0	50.7	29.2	14	95	
Thirupattur	34.8	-0.3	25.0	0.5	60	-12	0.0	97.0	53.1	20	95	
Tiruchirappalli_AP	34.3	-2.5	26.8	0.1	72	7	0.0	123.7	102.2	35	87	z*
Tiruthani	35.7	-1.2	26.0	-0.3	74	8	0.0	128.2	87.5	19	101	
Tondi	34.4	-0.1	26.0	-0.6	67	-1	0.0	88.2	76.0	33	88	
Thoothukudi	36.0	0.1	27.1	0.9	80	5	0.0	0.0	-0.8	23	63	
Udagamandalam	20.6	2.2	13.7	2.0	85	-2	1.8	122.6	62.7	43	116	r*
Valparai	26.0	2.1	15.5	-2.2	94	2	0.6	221.0	21.2	86	290	r*
Vellore	37.1	0.7	26.4	0.8	79	11	3.7	45.6	-2.3	13	103	r*

Vellore 37.1 0.7 26.4 0.8 79 11 3.7 45.6 -2.3 13 103 r\*


\*Weather at 0830 hours IST. Other remarks refer to preceding 24 hours. NA-Not avble D-Duststorm I-Lightning d-drizzle mmist s-snow r-rain h-hail f-fog p-shower z-haze t-thunderstorm tr-rainfall not measurable. Tr-rainfall 0.01 to 0.49 cm APAirport plus sign omitted when departures above normal.

# GOVERNMENT OF INDIA, MINISTRY OF EARTH SCIENCES INDIA METEOROLOGICAL DEPARTMENT

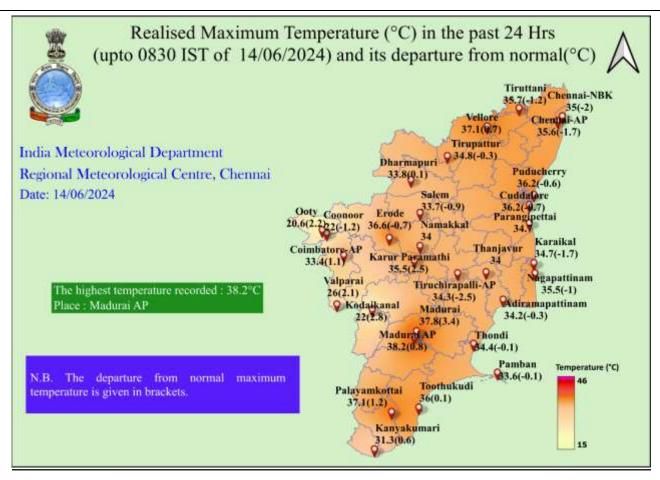
# REGIONAL METEOROLOGICAL CENTRE, CHENNAI

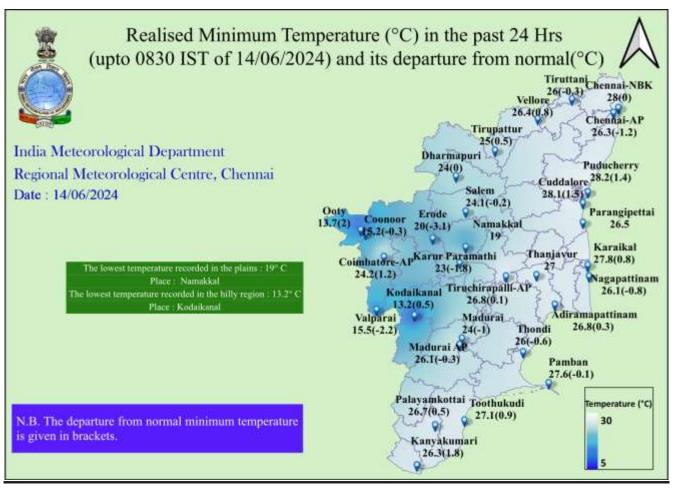
Pilotolohulaa dali		naturall distribution for 5	Family blacks & Bushinghamus
DistrictAise day	y / seesonai	raintali distribution for I	Tamil Nadu & Puducherry

SOUTH	WEST-MONSOON RAINFALL 2024		14.08.2024		From 01.	From 01.06.2024 to 14.06.2024		
CODE	NAME	ACTUAL in mm	NORMAL in mm	PDN*	ACTUAL in mm	NORMAL in mm	PDN*	
	STATES	111						
31	TAMIL NADU	0.9	2.3	-59	64.6	27.4	136	
- 110	MET. SUBDIVISIONS							
31	TAMIL NADU & PUDUCHERRY				**			
534	ARIYALUR	0.0	1.0	-100	42.1	25.7	64	
687	CHENGALPATTU	8.0	5.4	49	70.6	26.5	166	
461	CHENNAI	0.5	6.1	-91	94.4	29.7	218	
462	COMBATORE	0.1	6.1	-98	83.7	62.0	35	
463	CUDDALORE	0.0	2.6	-100	71.2	27.5	159	
464	DHARMAPURI	2.3	2.7	-17	94.1	36.7	156	
465	DINDIGUL	0.0	1.5	-100	51.7	25.6	102	
466	ERODE	0.4	1.0	-65	50.9	25.2	102	
688	KALLAKURICHI	0.4	2.7	-85	73.4	28.9	154	
467	KANCHEEPURAM	3.5	4.7	-25	88.8	35.7	149	
468	KANYAKUMARI	0.0	6.1	-100	94.6	95.6	-1	
636	KARAIKAL	0.0	1.4	-100	41.7	34.9	19	
469	KARUR	0.0	0.5	-100	67.8	14.8	358	
470	KRISHNAGIRI	1.1	1.9	-42	112.0	32.4	246	
471	MADURAI	0.0	1.3	-100	65.2	21.6	202	
695	MAYILADUTHURAI	0.0	2.3	-100	37.9	24.2	57	
472	NAGAPATTINAM	0.0	2.2	-100	35.1	21.9	60	
473	NAMAKKAL.	3.3	1,2	174	74.6	24.2	208	
474	NILGIRIS	1.2	6.3	-81	108.3	74.3	46	
475	PERAMBALUR	0.0	1.1	-100	38.5	21.4	80	
476	PUDUCHERRY	0.0	2.5	-100	34.1	24.7	38	
477	PUDUKKOTTAI	0.0	0.9	-100	66.8	21.4	212	
478	RAMANATHAPURAM	0.0	0.4	-100	35.7	9.1	293	
689	RANIPET	1.7	5.0	-66	95.1	38.0	150	
479	SALEM	3.5	1.8	93	100000		174	
480	SIVAGANGA	0.0	1.7	-100	86.3 68.2	31.5 26.1		
690	TENKASI	0.0	1.2	-100			161	
	Control of the Contro	0.0			10.0	21.3	-53	
481	THANJAVUR		1.2	-100	50.2	21.1	138	
482	THENI	0.0	1.3	-100	50.4	15.9	217	
483	TIRUNELVELI	0.0	0.6	-100	37.5	13.1	187	
691	TIRUPATTUR	0.0	5.6	-100	107.6	42.0	156	
535	TIRUPPUR	0.0	0.4	-100	40.0	14.4	178	
484	TIRUVALLUR	0.4	5.9	-93	112.2	35.2	219	
485	TIRUVANNAMALAI	4.7	4.6	3	74.1	35.1	111	
486	TIRUVARUR	0.0	2.0	-100	41.7	20.5	103	
488	тоотникиві	0.0	0.0	-100	5.7	3.7	55	
487	TRICHY	0.1	1.0	-92	81.1	19.0	327	
489	VELLORE	2.2	4.7	-52	43.0	38.4	12	
490	VILLUPURAM	0.0	3.5	-100	39.8	26.9	48	
491	VIRUDHUNAGAR	0.0	0.4	-100	70.7	12.9	448	
	SUBDIVISION RAINFALL	0.9	2.3	-60	64.5	27.4	136	
BEND	PDN*	Percenta	age Departure from	n Normal				









<u>Legends:</u>	
North Tamil Nadu	Chennai, Kancheepuram, Chengalpattu, Tiruvallur, Cuddalore, Villupuram,
(NTN) districts	Tirupattur, Vellore, Ranipet, Kallakurichi, Tiruvannamalai, Krishnagiri,
	Dharmapuri, Salem, Namakkal, Karur, Erode, Thanjavur, Tiruvarur,
	Mayiladuthurai, Nagapattinam, Pudukottai, Nilgiris, Coimbatore, Tiruppur,
	Tiruchirapalli, Ariyalur, Perambalur.
South Tamil Nadu	Dindigul, Theni, Virudhunagar, Madurai, Sivagangai, Ramanathapuram,
(STN) districts	Thoothukudi, Thenkasi, Tirunelveli, Kanyakumari.
Interior Tamil Nadu	Tirupattur, Vellore, Ranipet, Kallakurichi, Tiruvannamalai, Kancheepuram,
(ITN) districts	Krishnagiri, Dharmapuri, Salem, Namakkal, Karur, Erode, Nilgiris,
	Coimbatore, Tiruppur, Tiruchirapalli, Ariyalur, Perambalur, Sivagangai,
	Virudhunagar, Theni, Dindigul, Madurai, Thenkasi.
North interior Tamil	Tirupattur, Vellore, Ranipet, Kallakurichi, Tiruvannamalai, Kancheepuram,
Nadu (NITN) districts	Krishnagiri, Dharmapuri, Salem, Namakkal, Karur, Erode, Nilgiris,
	Coimbatore, Tiruppur, Tiruchirapalli, Ariyalur and Perambalur.
South interior Tamil	Sivagangai, Virudhunagar, Theni, Dindigul, Madurai, Thenkasi.
Nadu (SITN) districts	
Coastal Tamil Nadu	Tiruvallur, Chennai, Chengalpattu, Villupuram, Cuddalore, Thanjavur,
(CTN) districts	Tiruvarur, Mayiladuthurai, Nagapattinam, Pudukottai, Ramanathapuram,
	Thoothukudi, Tirunelveli, Kanyakumari.
North Coastal Tamil	Tiruvallur, Chennai, Chengalpattu, Villupuram, Cuddalore, Thanjavur,
Nadu (NCTN)	Tiruvarur, Mayiladuthurai, Nagapattinam, Pudukottai.
districts	
South Coastal Tamil	Ramanathapuram, Thoothukudi, Tirunelveli, Kanyakumari.
Nadu (SCTN) districts	
Delta Districts	Thanjavur, Tiruvarur, Nagapattinam, Mayiladuthurai, Pudukottai and
	Karaikal area.
Delta and Adjoining	Thanjavur, Tiruvarur, Nagapattinam, Mayiladuthurai, Pudukottai, Karaikal
districts	and Tiruchirapalli, Perambalur, Ariyalur, Cuddalore.
Western Ghat districts	Nilgiris, Coimbatore, Tiruppur, Theni, Dindigul, Thenkasi, Virudhunagar
PDC	Puducherry and Karaikal

For more details visit <a href="www.mausam.imd.gov.in/chennai">www.mausam.imd.gov.in/chennai</a>