

இந்திய அரசு

இந்திய வானிலை ஆய்வு துறை மண்டல வானிலை ஆய்வு மையம் 6, கல்லூரி சாலை, சென்னை–600006

தொலைபேசி : 044- 28271951



GOVERNMENT OF INDIA

INDIA METEOROLOGICAL DEPARTMENT Regional Meteorological Centre No. 6, College Road, Chennai-600006 Phone: 044-28271951

DATE: Tuesday, October 29, 2024 (7 Karthika 1946)

Time of issue: 1300 Hrs IST

DAILY WEATHER REPORT FOR TAMILNADU, PUDUCHERRY & KARAIKAL AREA

Summary of observations over Tamil Nadu, Puducherry and Karaikal recorded at 0830 hrs IST:

Rainfall occurred at one or two places over Tamilnadu (at a few places over South Interior Tamilnadu; at one or two places over North Interior Tamilnadu and Coastal Tamilnadu). Very light rain occurred over Puducherry. Dry weather prevailed over Karaikal area.

CHIEF AMOUNT OF RAINFALL IN CENTIMETERS: Chinnakalar (dist Coimbatore), Sholavandan (dist Madurai) 4 each, Sathiar (dist Madurai), Marungapuri (dist Thiruchirappalli), Viralimalai (dist Pudukkottai) 3 each, Andipatti (dist Madurai) 2, Vadipatti (dist Madurai), Cincona (dist Coimbatore), Valparai PTO (dist Coimbatore), Manjalar (dist Theni), Nilakottai (dist Dindigul), Gundar Dam (dist Tenkasi), Upasi TRF AWS (dist The Nilgiris), Dindigul (dist Dindigul), Madukkur (dist Thanjavur), Tiruchirappalli Airport (dist Thiruchirappalli), Vathalai Anaicut (dist Thiruchirappalli) 1 each.

DESCRIPTION OF TEMPERATURE: (in the plains)

Madurai Airport recorded the highest maximum temperature of **36.4**°C. **Erode** recorded the lowest minimum temperature of **18.4**°.

SYNOPTIC METEOROLOGICAL FEATURE:

Light to moderate Northwesterlies / Westerlies / Southwesterlies is prevailing over the region in the lower tropospheric levels.

FORECAST & WARNINGS FOR TAMILNADU AND PUDUCHERRY FOR NEXT SEVEN DAYS

Day 1 (29.10.2024)	Light to moderate rain is likely to occur at one or two places over Tamilnadu, Puducherry and Karaikal area.
Day 2 (30.10.2024)	Light to moderate rain is likely to occur at one or two places over Tamilnadu, Puducherry and Karaikal area.
Day 3 (31.10.2024)	Light to moderate rain at a few places with thunderstorm and lightning at one or two places over Tamilnadu, Puducherry and Karaikal area.
Day 4 (01.11.2024)	Light to moderate rain at a few places with thunderstorm and lightning at one or two places is likely to occur over Tamilnadu, Puducherry and Karaikal area. Heavy rain is likely to occur at isolated places over Erode, Krishnagiri, Dharmapuri, Salem, Tirupattur, Namakkal, Tiruchirappalli, Theni, Dindigul, Madurai and Karur districts.
Day 5 (02.11.2024)	Light to moderate rain at a few places with thunderstorm and lightning at one or two places is likely to occur over Tamilnadu, Puducherry and Karaikal area.

	Heavy rain is likely to occur at isolated places over Ghat areas of Tenkasi and Tirunelveli districts; Nilgiris, Coimbatore, Tiruppur, Erode, Theni, Dindigul, Madurai, Kanyakumari and Virudhunagar districts.						
Day 6 (03.11.2024)	Light to moderate rain is likely to occur at a few places over Tamilnadu, Puducherry and Karaikal area.						
Day 7 (04.11.2024)	Light to moderate rain is likely to occur at a few places over Tamilnadu, Puducherry and Karaikal area.						

HEAVY RAINFALL WARNING						
Day 4 (01.11.2024)	Heavy rain is likely to occur at isolated places over Erode , Krishnagiri , Dharmapuri , Salem , Tirupattur , Namakkal , Tiruchirappalli , Theni , Dindigul , Madurai and Karur districts.					
Day 5 (02.11.2024)	Heavy rain is likely to occur at isolated places over Ghat areas of Tenkasi and Tirunelveli districts ; Nilgiris , Coimbatore , Tiruppur , Erode , Theni , Dindigul , Madurai , Kanyakumari and Virudhunagar districts .					

THUNDERSTORM WARNING						
Day 3 (31.10.2024) to Day 5 (02.11.2024)	Thunderstorm with lightning is likely to occur at one or two places over Tamilnadu , Puducherry and Karaikal area .					

LOCAL FORECAST FOR CHENNAI CITY AND NEIGHBOURHOOD						
29.10.2024	Sky condition is likely to be partly cloudy. Light rain is likely to occur in some areas. Maximum temperature is likely to be around 35°C and Minimum temperature is likely to be around 27°C .					
30.10.2024	Sky condition is likely to be partly cloudy. Light rain is likely to occur in some areas. Maximum temperature is likely to be 35-36°C and Minimum temperature is likely to be 26-27°C.					
31.10.2024 *(DIWALI DAY)*	Sky condition is likely to be partly cloudy. Light rain is likely to occur in some areas. Maximum temperature is likely to be 34-35°C and Minimum temperature is likely to be 26-27°C.					

P.SENTHAMARAI KANNAN SCIENTIST 'F' For Deputy Director General of Meteorology, Regional Meteorological Centre, Chennai.

OBSERVATIONS REC	CORDE	AT 0830	HRS	IST OF D	ATE:29	-10-2024	(7 Kar	tika 1946 S <i>A</i>	NKA)			
	Temp	Temperature Degrees celsius			Humidity percentage		Rainfall					Weather remarks
	Ma	Maximum		Minimum		Don		Millimeters		Centimeters		
Stations	Past 24 Hrs	Dep. from normal	Past 24 Hrs	24 from	0830 Hrs IST	Dep. from normal	1/1	Seasons total from	Departure from normal	Year's total from	Annual normal	
	∘C	°C	۰C	°C	%	%	mm	1-10-2024	mm	1-1- 2024	cm	
Adiramapattinam	35.0	3.8	26.5	2.7	78	-7	0.0	280.0	70.7	84	124	
Chennai	35.2	4.2	28.2	4.3	88	4	0.0	356.6	100.4	114	140	
Chennai_AP	35.5	4.5	27.4	3.7	88	4	0.0	284.4	17.6	112	138	m*
Coimbatore_AP	33.0	2.1	22.4	0.5	75	-8	0.0	281.5	150.0	63	59	m*
Coonoor	22.6	2.5	14.0	0.1	80	-5	0.0	205.6	-119.4	134	159	
Cuddalore	33.4	2.6	25.6	1.9	91	5	0.0	235.3	-2.9	87	134	
Dharmapuri	31.0	1.5	22.5	1.6	78	-5	0.0	283.0	119.5	82	91	
Erode	35.2	3.4	18.4	-3.2	83	9	0.0	229.8		63		
Kanyakumari	31.8	1.1	25.2	1.2	79	-1	0.0	100.9	-29.0	69	75	
KarurParamathi	35.5	5.1	20.5	-1.7	77	-7	0.0	320.8	194.8	81	59	
Karaikal	33.8	3.0	27.5	3.2	77	-9	0.0	192.4	-44.1	69	150	
Kodaikanal	17.8	0.7	11.6	0.8	90	2	0.3	284.5	42.6	129	158	
Madurai_City	34.6	1.8	24.8	1.3	82	6	0.0	385.4		82		
Madurai_AP	36.4	4.3	24.1	0.7	77	-2	5.6	217.8	56.9	55	85	r*
Nagapattinam	34.5	3.7	27.1	2.7	80	-8	0.0	131.4	-96.4	65	143	
Namakkal	34.5		NA		NA		NA					
Palayamkottai	35.1	3.2	25.4	1.5	70	-12	0.0	43.4	-106.4	41	73	
Pamban	33.6	2.4	26.9	1.7	78	-4	0.0	249.7	58.1	61	91	
Parangipettai	34.1		27.1		90		0.0	267.0	25.9	73	139	
Puducherry	34.6	3.3	27.3	3.9	81	-6	0.1	179.7	-67.3	97	134	
Salem	33.0	1.7	23.8	1.7	76	-6	0.0	410.0	235.5	118	102	z*
Thanjavur	35.0		26.0		81		0.0	175.6	1.1	48	95	
Thirupattur	29.0	-0.5	24.2	2.9	70	-14	0.0	256.0	121.0	93	95	
Tiruchirappalli_AP	35.1	3.5	25.0	1.3	82	-1	9.6	340.6	203.3	84	87	r*
Tiruthani	34.6	4.3	25.0	2.9	86	5	0.0	133.8	-16.8	93	101	
Tondi	34.1	2.7	27.0	2.8	73	-10	0.0	260.6	68.3	85	88	
Thoothukudi	32.5	1.0	25.7	1.8	71	-12	0.0	59.5	-104.4	34	63	
Udagamandalam	18.7	0.3	10.2	0.0	77	-12	0.0	154.6	-12.8	108	116	
Valparai	27.0	1.5	16.0	-0.4	95	4	13.0	568.4	335.9	409	290	r*
Vellore	33.4	2.6	24.6	2.9	84	-1	0.0	201.1	61.7	94	103	z*
			1			1		1			1	

*Weather at 0830 hours IST. Other remarks refer to preceding 24 hours. NA-Not avble D-Duststorm I-Lightning d-drizzle m-mist s-snow r-rain h-hail f-fog p-shower z-haze t-thunderstorm tr-rainfall not measurable. Tr-rainfall 0.01 to 0.49 cm AP-Airport plus sign omitted when departures above normal.

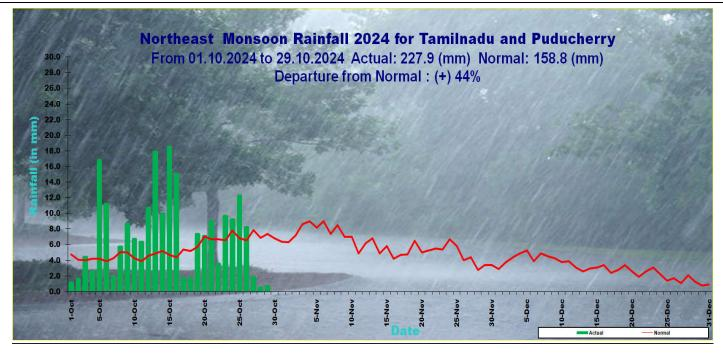
GOVERNMENT OF INDIA, MINISTRY OF EARTH SCIENCES

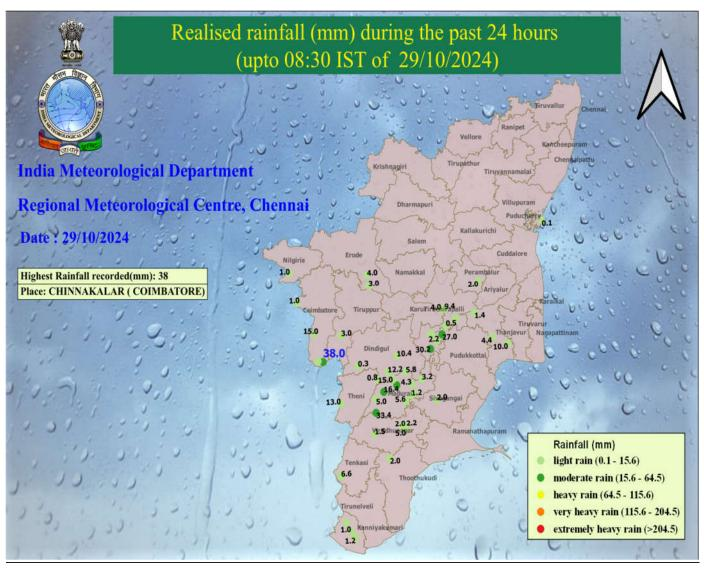
INDIA METEOROLOGICAL DEPARTMENT

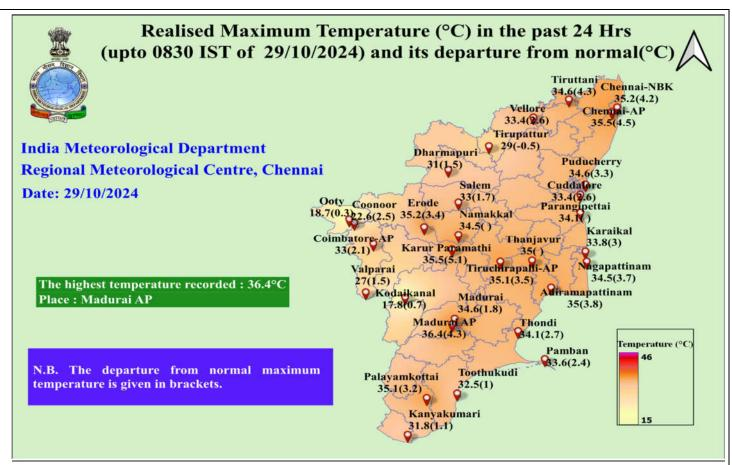
REGIONAL METEOROLOGICAL CENTRE, CHENNAI

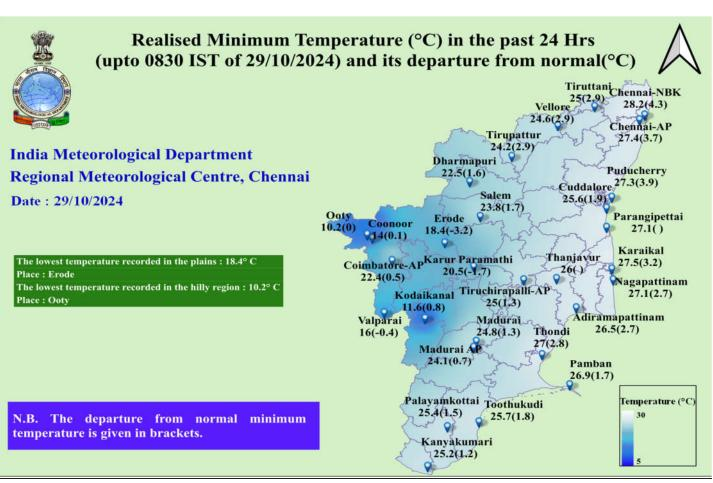
Districtwise daily / seasonal rainfall distribution for Tamil Nadu & Puducherry	y
---	---

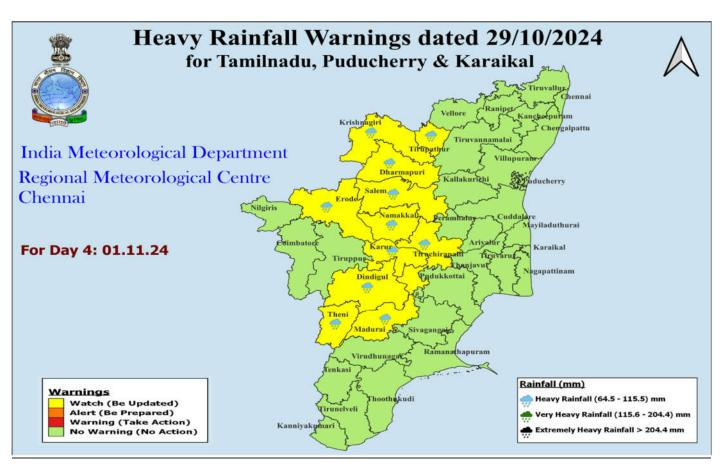
NORTH	EAST MONSOON RAINFALL 2024		29.10.2024		From 01.10.2024 to 29.10.2024			
CODE	NAME	ACTUAL in mm**	NORMAL in mm	PDN*	ACTUAL in mm	NORMAL in mm	PDN*	
	STATES							
31	TAMIL NADU	0.7	7.4	-91	228.0	158.5	44	
	MET. SUBDIVISIONS							
31	TAMIL NADU & PUDUCHERRY							
534	ARIYALUR	0.0	8.6	-100	163.0	144.4	13	
687	CHENGALPATTU	0.0	11.2	-100	215.7	213.1	1	
461	CHENNAI	0.0	14.2	-100	345.5	248.5	39	
462	COIMBATORE	2.7	5.1	-47	331.6	150.2	121	
463	CUDDALORE	0.0	12.5	-100	198.4	189.4	5	
464	DHARMAPURI	0.0	7.2	-100	218.5	153.0	43	
465	DINDIGUL	2.4	6.2	-62	305.4	181.6	68	
466	ERODE	0.4	4.7	-91	194.5	141.6	37	
688	KALLAKURICHI	0.0	7.7	-100	170.6	149.1	14	
467	KANCHEEPURAM	0.0	11.1	-100	159.4	174.2	-9	
468	KANYAKUMARI	0.3	10.6	-97	270.2	232.0	16	
636	KARAIKAL	0.0	16.6	-100	192.3	236.5	-19	
469	KARUR	0.0	5.2	-100	203.5	122.7	66	
470	KRISHNAGIRI	0.0	6.0	-100	252.7	153.7	64	
471	MADURAI	5.7	5.8	-2	314.4	162.4	94	
695	MAYILADUTHURAI	0.0	13.3	-100	190.0	214.2	-11	
472	NAGAPATTINAM	0.0	13.6	-100	119.0	211.9	-44	
473	NAMAKKAL	0.0	6.3	-100	179.4	129.2	39	
474	NILGIRIS	0.0	6.4	-99	227.2	209.2	9	
475	PERAMBALUR	0.2	7.2	-97	169.2	152.6	11	
476	PUDUCHERRY	0.1	17.5	-99	179.7	247.0	-27	
477	PUDUKKOTTAI	1.1	5.8	-81	225.8	127.6	77	
478	RAMANATHAPURAM	0.0	7.7	-100	190.5	171.7	11	
689	RANIPET	0.0	7.3	-100	165.4	138.4	20	
479	SALEM	0.0	6.5	-100	227.1	156.9	45	
480	SIVAGANGA	0.2	5.7	-96	313.8	171.6	83	
690	TENKASI	1.9	7.5	-75	98.5	158.9	-38	
481	THANJAVUR	0.7	9.6	-93	222.1	155.4	43	
482	THENI	1.1	3.5	-69	191.1	157.8	21	
483	TIRUNELVELI	0.0	7.5	-100	115.2	137.1	-16	
691	TIRUPATTUR	0.0	6.0	-100	270.6	121.7	122	
535	TIRUPPUR	0.2	3.7	-96	265.0	130.8	103	
484	TIRUVALLUR	0.0	14.2	-100	252.1	191.9	31	
485	TIRUVANNAMALAI	0.0	8.0	-100	186.7	162.6	15	
486	TIRUVARUR	0.0	13.0	-100	199.7	179.2	11	
488	TOOTHUKUDI	0.1	6.6	-99	524.4	139.9	275	
487	TRICHY	2.8	6.8	-59	215.9	135.4	59	
489	VELLORE	0.0	5.5	-100			47	
					205.9	140.0		
490 491	VILLUPURAM VIRUDHUNAGAR	0.0	11.3	-100	161.2	162.8	-1	
491	No. of Contract of	0.9	6.4	-85	149.3	159.3	-6	
-	SUBDIVISION RAINFALL	0.7	7.4	-91 Normal	227.9	158.8	44	
3END	PDN*	Percenta	ige Departure from	n Normai				

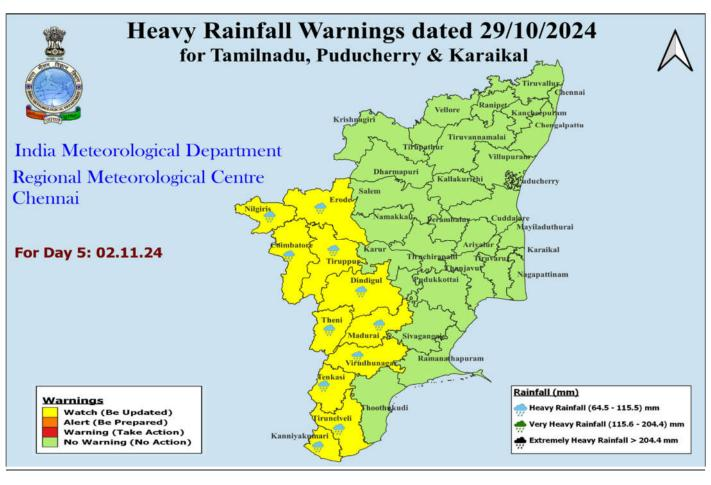












Legends:	
North Tamil Nadu	Chennai, Kancheepuram, Chengalpattu, Tiruvallur, Cuddalore, Villupuram,
(NTN) districts	Tirupattur, Vellore, Ranipet, Kallakurichi, Tiruvannamalai, Krishnagiri,
	Dharmapuri, Salem, Namakkal, Karur, Erode, Thanjavur, Tiruvarur,
	Mayiladuthurai, Nagapattinam, Pudukottai, Nilgiris, Coimbatore, Tiruppur,
	Tiruchirapalli, Ariyalur, Perambalur.
South Tamil Nadu	Dindigul, Theni, Virudhunagar, Madurai, Sivagangai, Ramanathapuram,
(STN) districts	Thoothukudi, Thenkasi, Tirunelveli, Kanyakumari.
Interior Tamil Nadu	Tirupattur, Vellore, Ranipet, Kallakurichi, Tiruvannamalai, Kancheepuram,
(ITN) districts	Krishnagiri, Dharmapuri, Salem, Namakkal, Karur, Erode, Nilgiris,
	Coimbatore, Tiruppur, Tiruchirapalli, Ariyalur, Perambalur, Sivagangai,
	Virudhunagar, Theni, Dindigul, Madurai, Thenkasi.
North interior Tamil	Tirupattur, Vellore, Ranipet, Kallakurichi, Tiruvannamalai, Kancheepuram,
Nadu (NITN) districts	Krishnagiri, Dharmapuri, Salem, Namakkal, Karur, Erode, Nilgiris,
	Coimbatore, Tiruppur, Tiruchirapalli, Ariyalur and Perambalur.
South interior Tamil	Sivagangai, Virudhunagar, Theni, Dindigul, Madurai, Thenkasi.
Nadu (SITN) districts	
Coastal Tamil Nadu	Tiruvallur, Chennai, Chengalpattu, Villupuram, Cuddalore, Thanjavur,
(CTN) districts	Tiruvarur, Mayiladuthurai, Nagapattinam, Pudukottai, Ramanathapuram,
	Thoothukudi, Tirunelveli, Kanyakumari.
N. (1.C. (1.T. !)	
North Coastal Tamil	Tiruvallur, Chennai, Chengalpattu, Villupuram, Cuddalore, Thanjavur,
Nadu (NCTN) districts	Tiruvarur, Mayiladuthurai, Nagapattinam, Pudukottai.
South Coastal Tamil	Domonothonomon Thoothulus di Timun alvali Vanvalusmoni
Nadu (SCTN) districts	Ramanathapuram, Thoothukudi, Tirunelveli, Kanyakumari.
Delta Districts	Thanjavur, Tiruvarur, Nagapattinam, Mayiladuthurai, Pudukottai and
Deta Districts	Karaikal area.
Delta and Adjoining	Thanjavur, Tiruvarur, Nagapattinam, Mayiladuthurai, Pudukottai, Karaikal
districts	and Tiruchirapalli, Perambalur, Ariyalur, Cuddalore.
Western Ghat districts	Nilgiris, Coimbatore, Tiruppur, Theni, Dindigul, Thenkasi, Virudhunagar
PDC	Puducherry and Karaikal

For more details visit www.mausam.imd.gov.in/chennai