

இந்திய அரசு

இந்திய வானிலை ஆய்வு துறை மண்டல வானிலை ஆய்வு மையம் 6, கல்லூரி சாலை, சென்னை–600006

தொலைபேசி : 044- 28271951



GOVERNMENT OF INDIA

INDIA METEOROLOGICAL DEPARTMENT Regional Meteorological Centre No. 6, College Road, Chennai-600006 Phone: 044-28271951

Time of issue: 1300 Hrs IST

DATE: Tuesday, April 16, 2024 (27 Chaitra 1946)

DAILY WEATHER REPORT FOR TAMILNADU, PUDUCHERRY & KARAIKAL AREA

Summary of observations over Tamil Nadu and Puducherry recorded at 0830 hrs IST:

Rainfall occurred at a few places over South Tamilnadu; Rainfall occurred at one or two places over North Tamilnadu. Dry weather prevailed over Puducherry and Karaikal area.

CHIEF AMOUNT OF RAINFALL IN CENTIMETERS:

Papanasam (dist Tirunelveli) 6, Servalar Dam (dist Tirunelveli), Valinokam (dist Ramanathapuram) 4 each, Cheranmahadevi (dist Tirunelveli), Tiruchendur (dist Thoothukudi), Oothu (dist Tirunelveli), Kannadaian Anicut (dist Tirunelveli) 3 each, Manimutharu (dist Tirunelveli), Nalumukku (dist Tirunelveli), Kakkachi (dist Tirunelveli), Manjolai (dist Tirunelveli) 2 each, Surangudi (dist Thoothukudi), Kodaikanal Boat Club (dist Dindigul), Pilavakkal_Periyar Dam (dist Virudhunagar), Kulasekarapattinam (dist Thoothukudi), Bodinaickanur (dist Theni), Ramanadhi Dam Section (dist Tenkasi), Kamudhi (dist Ramanathapuram), Ambasamudram (dist Tirunelveli), Kayalpattinam (dist Thoothukudi) 1 each.

DESCRIPTION OF TEMPERATURE:

During the 24-hr ending 08:30 IST of today (**16.04.2024**), the maximum temperatures over Tamilnadu were generally near normal over Tamilnadu, Puducherry & Karaikal area.

They were 37°C to 40°C over the plains of north interior Tamilnadu, 33°C to 37°C over the north coastal areas and plains of south Tamilnadu, Puducherry & Karaikal and 19°C to 29°C over the hilly areas.

Highest maximum temperature was recorded over **Erode: 40.2°C (+2.4°C)** followed by **Salem: 39.8°C (+2.0°C)**.

Chennai recorded normal maximum temperature (MBK:36.0°C and NBK:34.6°C).

MAXIMUM TEMPERATURE (24 HOURS CHANGE):

Markedly rise (4.1° C or more)	
Appreciably rise (2.1° C to 4.0° C)	Over Nilgiris district.
Appreciable fall (-2.1 ° C to -4.0° C)	Over Ramanathapuram district.
Markedly fall (-4.1° C or less)	
No large change (-2.1° C to 2.0° C)	Over the rest of the subdivision.

MAXIMUM TEMPERATURE (DEPARTURE):

Markedly above normal	Over Nilgiris district.
(5.1 °C or more)	
Appreciably above Normal	Over Coimbatore district.

(3.1-5.0 °C)								
Above normal (1.6° C to 3.0° C)	Over Thanjavur, Dharmapuri, Erode and Salem							
, ,	districts.							
Below normal (-1.6 ° to -3.0 ° C)	Over Tirunelveli district.							
Appreciably below normal								
(-3.1 to -5.0°C)								
Markedly below normal (-5.1 or less)								
Normal (-1.5° C to 1.5° C)	Over the rest of the subdivision.							

Namakkal recorded the lowest minimum temperature of 19.5°C in the plains of the region.

MINIMUM TEMPERATURE (24 HOURS CHANGE):

Markedly rise (4.1° c or more)	
Appreciable rise (2.1 ° C to 4.0°)	Over Thoothukudi district.
Appreciable fall (-2.1° C to -4.0°)	
Markedly fall (-4.1° C or less)	
No large change (-2.0° C to 2.0° C)	Over the rest of the subdivision.

MINIMUM TEMPERATURE (DEPARTURE):

N.C. 1 11 1 1 1	
Markedly above normal	
(5.0 ° C or more)	
Appreciably above Normal	
(3.1° C to 5.0 ° C)	
Above Normal (1.6 °C to 3.0 °C)	Over Tirunelveli and Thoothukudi districts.
Below normal (-1.6 ° to -3.0 ° C)	Over Dharmapuri, Erode, Karur and Dindigul districts.
Appreciably below normal	
(-3.1° C to -5.0°C)	
Markedly below normal	
(- 5.0° C or less)	
Normal (-1.5° C to 1.5° C)	Over the rest of the subdivision.

Synoptic Meteorological feature:

Yesterday's cyclonic circulation over Gulf of Mannar now lies over south Tamil Nadu & neighbourhood and extends upto 1.5 km above mean sea level.

A cyclonic circulation lies over Rayalaseema at 1.5 km above mean sea level.

A trough runs from Marathwada to North Interior Karnataka at 0.9 km above mean sea level.

FORECAST & WARNINGS FOR TAMILNADU AND PUDUCHERRY FOR NEXT SEVEN DAYS

	Light to Moderate rain is likely to occur at one or two places over South
Day 1 (16.04.2024)	Tamilnadu.
	Dry weather is very likely to prevail over North Tamilnadu, Puducherry and
	Karaikal area.
	Light to Moderate rain is likely to occur at one or two places over Western
Day 2 (17.04.2024)	Ghats districts.
	Dry weather is very likely to prevail over rest Tamilnadu, Puducherry and
	Karaikal area.
Day 3 (18.04.2024)	Light to Moderate rain with thunderstorm and lighting is likely to occur at

	one or two places over Tamilnadu, Puducherry and Karaikal area.
Day 4 (19.04.2024)	Light to Moderate rain with thunderstorm and lighting is likely to occur at
Day 4 (19.04.2024)	one or two places over Tamilnadu, Puducherry and Karaikal area.
Day 5 (20.04.2024)	Light to Moderate rain is likely to occur at one or two places over Tamilnadu,
Day 5 (20.04.2024)	Puducherry and Karaikal area.
Day 6 (21.04.2024)	Light to Moderate rain is likely to occur at one or two places over Tamilnadu,
Day 6 (21.04.2024)	Puducherry and Karaikal area.
Dev. 7 (22.04.2024)	Light to Moderate rain is likely to occur at one or two places over Tamilnadu,
Day 7 (22.04.2024)	Puducherry and Karaikal area.

THUNDERSTORM WARNING							
Day 3 (18.04.2024)							
& Day 4 (19.04.2024)	Thunderstorm & lightning is likely to occur at one or two places over Tamilnadu .						

TEMPERATURE FORECAST						
	Maximum Temperature:					
	Gradual rise in maximum temperatures by 2-3°C during the next five days					
Day 1 (16.04.2024)	over Tamilnadu.					
to						
Day 5 (20.04.2024)	Relative Humidity: Humidity is likely to be about 30-50% in the afternoon					
	hours and 40-70% during the rest of the day over the plains of interior					
	districts; and 50-80% over the coastal areas during the next five days.					
	Maximum temperature is likely to be 2-3°C above normal at a few pockets					
Day 1 (16.04.2024)	over north Tamilnadu during the next two days.					
&	It is likely to be 37°C to 40°C at many pockets over the plains of the north					
Day 2 (17.04.2024)	interior districts; and 34°C to 38°C in most pockets over north coastal &					
	south Tamilnadu, Puducherry & Karaikal during the next 2 days.					
D 2(10 04 2024)	Maximum temperature is likely to be 2-4°C above normal at a few pockets					
Day 3(18.04.2024)	over interior Tamilnadu during 18.04.2024 – 20.04.2024.					
to Day 5(20.04.2024)	It is likely to be 38-41°C at many pockets over the plains of the interior					
Day 5(20.04.2024)	districts during 18.04.2024 – 20.04.2024.					

TEMPERATURE WARNING								
Day 1 (16.04.2024) to Day 5 (20.04.2024)	Due to high temperatures and humid conditions, hot and discomfort weather is likely at isolated pockets over Tamilnadu during the next five days.							

LOCAL FORECAST FOR CHENNAI CITY AND NEIGHBOURHOOD						
For next 24 hours	Sky condition is likely to be partly cloudy. Maximum temperature is likely to be 36-37 °C and Minimum temperature is likely to be around 27 °C.					
For next 48 hours	Sky condition is likely to be partly cloudy. Maximum temperature is likely to be 36-37 °C and Minimum temperature is likely to be around 27 °C.					

P. SENTHAMARAI KANNAN, SCIENTIST 'F' For Deputy Director General of Meteorology, Regional Meteorological Centre, Chennai

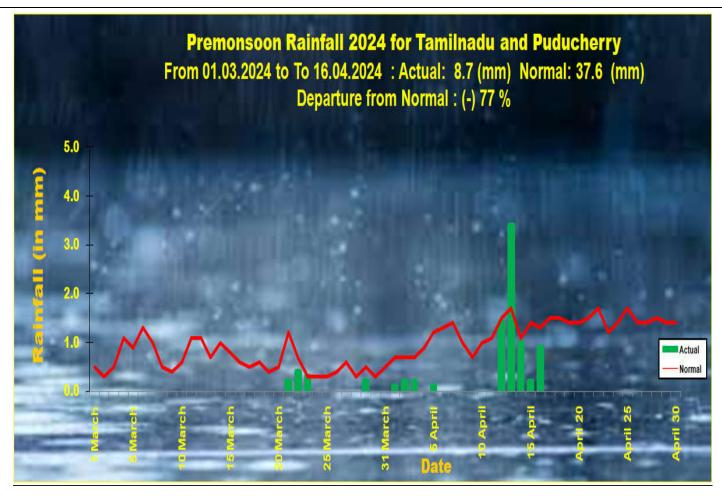
OBSERVATIONS RECORDED AT 0830 HRS IST OF DATE:16-04-2024 (27 Chaitra 1946 SAKA)												
	Temperature Degrees celsius			Humidity percentage		Rainfall						
	Maximum		Minimum		At Dep.		Millimeters			Centimeters		
Stations			Past	Dep.	0830	from			Departure		Annual	Weather
Stations	24	from	24 from	Hrs	normal	24	total	from	total	normal rem	remarks	
	Hrs	normal	Hrs	normal	IST	1101111111	Hrs	from	normal	from	noi mai	
	°C	°C	°C	°C	%	%	mm	1-3- 2024	mm	1-1- 2024	cm	
Adiramapattinam	36.1	1.7	25.7	-1.0	83	7	0.0	17.7	-34.4	5	124	
Chennai	34.6	-0.2	27.8	0.6	70	-5	0.0	0.0	-12.6	7	140	
Chennai_AP	36.0	0.0	25.6	-0.9	72	0	0.0	0.0	-18.4	8	138	Z*
Coimbatore_AP	37.0	0.7	25.4	1.3	78	3	0.0	0.0	-25.0	2	59	m*
Coonoor	24.0	-0.6	14.0	-1.4	74	-1	0.0	184.6	38.4	33	159	
Cuddalore	34.8	0.3	26.5	0.4	83	8	0.0	0.0	-25.4	15	134	
Dharmapuri	38.5	1.6	22.0	-2.1	74	6	0.0	0.0	-38.4	1	91	
Erode	40.2	2.4	21.0	-2.1	66	2	0.0	0.0		1		
Kanyakumari	34.3	1.1	27.6	1.3	75	2	0.5	82.1	22.6	9	75	r
KarurParamathi	38.5	1.2	23.0	-2.3	75	2	0.0	0.0	-27.7	2	59	
Karaikal	34.2	0.0	26.4	-0.1	78	1	0.0	2.0	-36.6	24	150	
Kodaikanal	20.6	-0.4	10.5	-1.7	64	-6	1.0	34.3	-88.2	12	158	r*
Madurai City	35.4	-1.1	24.4	-0.3	82	9	0.0	12.9		2		m*
Madurai AP	37.5	-0.2	26.6	0.8	80	13	tr	16.2	-27.4	3	85	d*
 Nagapattinam	34.4	0.3	26.6	0.1	75	-3	0.0	0.5	-38.8	29	143	
Namakkal	39.0		19.5		NA		0.0	0.0		1		
Palayamkottai	34.5	-2.1	27.6	2.0	82	4	2.0	2.0	-75.4	5	73	r*
Pamban	34.8	0.3	27.2	-0.3	81	6	0.0	51.7	6.0	12	91	
Parangipettai	35.0		26.0		83		0.0	0.0	-34.6	14	139	
Puducherry	35.2	0.6	26.4	-0.1	81	4	0.0	0.0	-29.5	18	134	
Salem	39.8	2.0	24.6	-0.8	73	3	0.0	2.2	-30.1	Tr	102	Z*
Thanjavur	37.0		27.2		71		0.0	1.0	-18.2	6	95	
Thirupattur	38.2		24.2	i	54	-17	0.0	0.0	-21.7	Tr	95	
Tiruchirappalli AP	38.7		26.4	0.0	72	2	0.0	0.0	-25.5	1	87	Z*
Tiruthani	38.5		23.5		64	-5	0.0	0.0	-20.8	3	101	
Tondi	34.4		26.0		76	0	0.0	17.8	-40.2	4	88	
Thoothukudi	32.0		27.5		77	-2	1.8				63	r*
Udagamandalam	28.1	5.5	11.2	1	53	-16	0.0	0.0	-60.1	5	116	
Valparai	31.5		16.5		90	3	0.0	35.2	-58.1	13	290	
Vellore	38.3		24.1		70	-4	0.0	0.0	-25.3	2	103	
7 CHOIC 0.0 70.1 70.7 70 77 0.0 0.0 72.33 2 103												

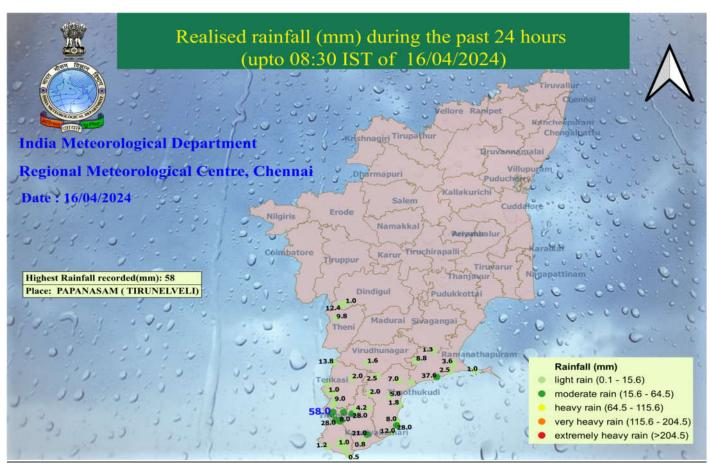
^{*}Weather at 0830 hours IST. Other remarks refer to preceding 24 hours. NA-Not avble D-Duststorm l-Lightning d-drizzle m-mist s-snow r-rain h-hail f-fog p-shower z-haze t-thunderstorm tr-rainfall not measurable. Tr-rainfall 0.01 to 0.49 cm AP-Airport plus sign omitted when departures above normal.

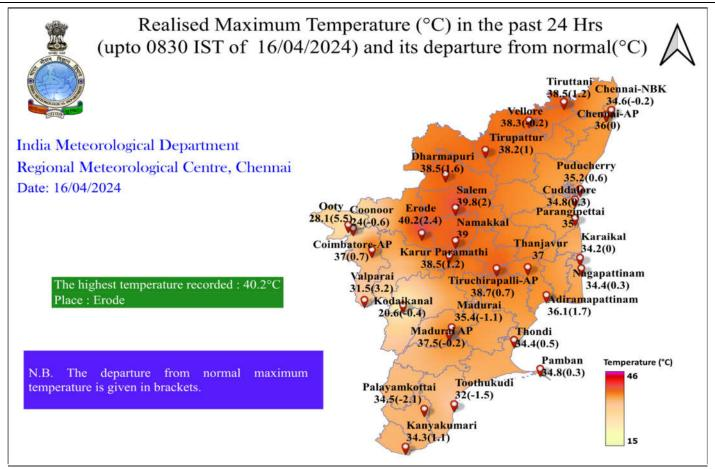
GOVERNMENT OF INDIA, MINISTRY OF EARTH SCIENCES INDIA METEOROLOGICAL DEPARTMENT

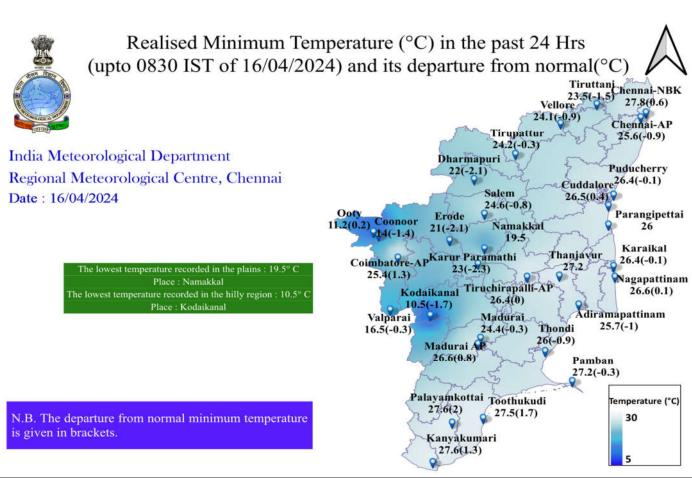
REGIONAL METEOROLOGICAL CENTRE, CHENNAI

PRE	******	easonal rainfall distribution for Tamil Nadu & Puducherry					
7716	MON8OON RAINFALL 2024	18.04.2024			From 01.03.2024 to 16.04.2024		
		ACTUAL in	NORMAL in mm	PDN*	ACTUAL in	NORMAL in mm	PDN*
CODE	NAME	mm	NOTOBAL III IIIII	PON	mm	NORMAC III IIIII	FUN
	STATES						
31	TAMIL NADU	0.9	1.3	-33	8.7	37.6	-77
	MET. SUBDIVISIONS						
31	TAMIL NADU & PUDUCHERRY						
534	ARIYALUR	0.0	0.6	-100	1.9	18.6	-90
687	CHENGALPATTU	0.0	0.2	-100	0.0	14.1	-100
461	CHENNAI	0.0	0.8	-100	0.0	11.7	-100
462	COIMBATORE	0.0	2.1	-100	4.6	46.7	-90
463	CUDDALORE	0.0	0.2	-100	0.0	26.6	-100
464	DHARMAPURI	0.0	1.6	-100	0.0	33.9	-100
465	DINDIGUL	1.3	2.6	-48	12.7	52.4	-76
466	ERODE	0.0	2.0	-100	0.9	38.1	-98
688	KALLAKURICHI	0.0	0.1	-100	0.0	17.8	-100
467	KANCHEEPURAM	0.0	0.4	-100	0.0	13.5	-100
468	KANYAKUMARI	0.3	4.0	-93	36.7	95.4	-62
636	KARAIKAL	0.0	0.1	-100	2.0	38.6	-95
469	KARUR	0.0	2.1	-100	0.0	26.9	-100
470	KRISHNAGIRI	0.0	1.9	-100	0.0	29.7	-100
471	MADURAI	0.0	2.3	-100	16.8	45.7	-63
695	MAYILADUTHURAI	0.0	0.0	-100	0.0	31.5	-100
472	NAGAPATTINAM	0.0	0.6	-100	17.0	39.0	-56
473	NAMAKKAL	0.0	1.3	-100	0.0	29.4	-100
474	NILGIRIS	0.0	1.9	-100	30.6	69.7	-56
475	PERAMBALUR	0.0	0.8	-100	0.0	17.5	-100
476	PUDUCHERRY	0.0	0.0	-100	0.0	29.5	-100
477	PUDUKKOTTAI	0.0	0.5	-100	8.3	26.4	-69
478	RAMANATHAPURAM	3.7	0.9	309	14.5	50.3	-71
689	RANIPET	0.0	0.3	-100	0.0	16.0	-100
479	SALEM	0.0	2.2	-100	0.1	35.9	-99
480	SIVAGANGA	0.0	1.8	-100	6.4	43.8	-85
690	TENKASI	2.4	2.6	-6	28.7	92.9	-69
	THANJAVUR	0.0	0.4	-100	10.1	29.8	-66
482	THENI	0.8	1.7	-56	17.6	62.8	-72
483	TIRUNELVELI	15.3	1.5	921	68.4	75.2	-9
691	TIRUPATTUR	0.0	1.1	-100	0.0	20.8	-100
535	TIRUPPUR	0.0	2.4	-100	0.0	29.6	-100
484	TIRUVALLUR	0.0	0.3	-100	0.3	15.8	-98
485	TIRUVANNAMALAI	0.0	0.3	-100	0.0	19.9	-100
486	TIRUVARUR	0.0	0.6	-100	6.5	32.6	-80
488	TOOTHUKUDI	3.7	1.4	164	14.9	60.1	-75
487	TRICHY	0.0	0.6	-100	3.0	24.0	-75
489	VELLORE	0.0	0.6	-100	0.0	21.4	-100
490	VILLUPURAM	0.0	0.0	-100		-	
491	VIRUDHUNAGAR	1.3	1.7	-100	0.0	13.3	-100
491					31.7	56.7	-44
EGEND	SUBDIVISION RAINFALL	0.9	1.3	-33	8.7	37.6	-77
	PDN* Percentage Departure from Normal Reinfell for the 24 hrs ending at 0630 hrs of date						









Legends:	
North Tamil Nadu	Chennai, Kancheepuram, Chengalpattu, Tiruvallur, Cuddalore, Villupuram,
(NTN) districts	Tirupattur, Vellore, Ranipet, Kallakurichi, Tiruvannamalai, Krishnagiri,
,	Dharmapuri, Salem, Namakkal, Karur, Erode, Thanjavur, Tiruvarur,
	Mayiladuthurai, Nagapattinam, Pudukottai, Nilgiris, Coimbatore, Tiruppur,
	Tiruchirapalli, Ariyalur, Perambalur.
South Tamil Nadu	Dindigul, Theni, Virudhunagar, Madurai, Sivagangai, Ramanathapuram,
(STN) districts	Thoothukudi, Thenkasi, Tirunelveli, Kanyakumari.
Interior Tamil Nadu	Tirupattur, Vellore, Ranipet, Kallakurichi, Tiruvannamalai, Kancheepuram,
(ITN) districts	Krishnagiri, Dharmapuri, Salem, Namakkal, Karur, Erode, Nilgiris,
	Coimbatore, Tiruppur, Tiruchirapalli, Ariyalur, Perambalur, Sivagangai,
	Virudhunagar, Theni, Dindigul, Madurai, Thenkasi.
North interior Tamil	Tirupattur, Vellore, Ranipet, Kallakurichi, Tiruvannamalai, Kancheepuram,
Nadu (NITN) districts	Krishnagiri, Dharmapuri, Salem, Namakkal, Karur, Erode, Nilgiris,
	Coimbatore, Tiruppur, Tiruchirapalli, Ariyalur and Perambalur.
South interior Tamil	Sivagangai, Virudhunagar, Theni, Dindigul, Madurai, Thenkasi.
Nadu (SITN) districts	
Coastal Tamil Nadu	Tiruvallur, Chennai, Chengalpattu, Villupuram, Cuddalore, Thanjavur,
(CTN) districts	Tiruvarur, Mayiladuthurai, Nagapattinam, Pudukottai, Ramanathapuram,
	Thoothukudi, Tirunelveli, Kanyakumari.
North Coastal Tamil	Tiruvallur, Chennai, Chengalpattu, Villupuram, Cuddalore, Thanjavur,
Nadu (NCTN)	Tiruvarur, Mayiladuthurai, Nagapattinam, Pudukottai.
districts	
South Coastal Tamil	Ramanathapuram, Thoothukudi, Tirunelveli, Kanyakumari.
Nadu (SCTN) districts	
Delta Districts	Thanjavur, Tiruvarur, Nagapattinam, Mayiladuthurai, Pudukottai and
	Karaikal area.
Delta and Adjoining	Thanjavur, Tiruvarur, Nagapattinam, Mayiladuthurai, Pudukottai, Karaikal
districts	and Tiruchirapalli, Perambalur, Ariyalur, Cuddalore.
Western Ghat districts	Nilgiris, Coimbatore, Tiruppur, Theni, Dindigul, Thenkasi, Virudhunagar
PDC	Puducherry and Karaikal

For more details visit www.mausam.imd.gov.in/chennai